#### State Route 37 Flood Reduction Project



#### Second Public Scoping Meeting – December 14, 2022



# Introduction to the Panel



- Matt O'Donnell
- Ahmed Rahid
- Kelsey Kress
- Cody Ericksen

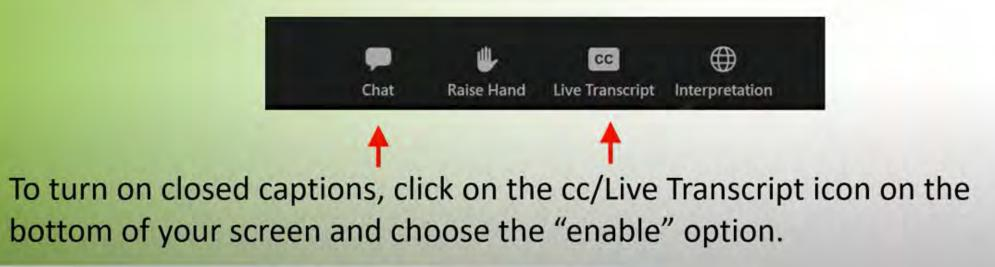
- Public Information Officer
- Regional Project Manager
- Project Engineer
- Senior Environmental Scientist



#### Access to Presentation and Transcription



- Link to Presentation: The meeting presentation will be posted on the project webpage. The link to the webpage is included in the Chat box.
- Transcription: The meeting is being transcribed.



*This meeting is being recorded. A link to the presentation will be posted on the project website.* http://www.sr37corridorprojects.com/



## **NON-DISCRIMINATION POLICY STATEMENT**



The California Department of Transportation, under Title VI of the Civil Rights Act of 1964, ensures "No person in the United States shall, on the ground of race, color, or national origin, be excluded from participation in, be denied the benefits of, or be subjected to discrimination under any program or activity receiving federal financial assistance."

Caltrans will make every effort to ensure nondiscrimination in all of its services, programs and activities, whether they are federally funded or not, and that services and benefits are fairly distributed to all people, regardless of race, color, or national origin. In addition, Caltrans will facilitate meaningful participation in the transportation planning process in a nondiscriminatory manner.

Related federal statutes, remedies, and state law further those protections to include sex, disability, religion, sexual orientation, and age.

For information or guidance on how to file a complaint, or obtain more information regarding Title VI, please contact the Title VI Branch Manager at (916) 324-8379 or visit the following web page: https://dot.ca.gov/programs/civil-rights/title-vi.



#### DECLARACIÓN DE LA NORMA DE NO DISCRIMINACIÓN



El Departamento de Transporte de California, bajo el Título VI de la Ley de Derechos Civiles de 1964, asegura que "Ninguna persona en los Estados Unidos, debido a su raza, color u origen nacional, será excluída de participar, ni se le negarán los beneficios, o será objeto de discriminación, en ningún programa o actividad que reciba ayuda financiera federal."

Caltrans hará todos los esfuerzos para asegurar que no exista discriminación en ninguno de sus servicios, programas y actividades, ya sea que reciban fondos del gobierno federal o no, y que los servicios y beneficios sean justamente distribuidos a todas las personas sin importar su raza, color, u origen nacional. Adicionalmente, Caltrans facilitará la participación significativa en el proceso de planeación de los programas de transporte de manera no discriminatoria.

Los estatutos federales relacionados, los remedios, y la ley estatal refuerzan estas protecciones para incluir el sexo, la discapacidad, la religión, la orientación sexual y la edad.

Para información u orientación sobre cómo presentar una queja o para obtener más información relacionada con el Título VI, por favor comuníquese con el Gerente del Título VI al teléfono (916) 324-8379 o visite la siguiente página de Internet: https://dot.ca.gov/programs/civil-rights/title-vi.



### **Meeting Purpose**



- Provide updates of the latest project development since the last Scoping Meeting in November 2021.
- Introduce the revised project alternatives
- Initiate a second public scoping comment period and obtain community input
- To provide and solicit information about the environmental resources that would be analyzed during the environmental process.

Public Scoping Comment Period is **December 14, 2022, through January 13, 2023** 

Public comments will be accepted until 5 p.m. on January 13, 2023





- Please hold comments and questions until the end of the presentation.
- Type questions in the chat box during the presentation or raise your hand to provide verbal comments during the Questions and Comments session.
- There is a two-minute time limit per verbal comment.
- Be respectful of other community members' concerns and input.



### **Meeting Agenda**



- 1. Background, Purpose and Need,
- 2. Proposed Project Alternatives
- 3. Environmental Process
- 4. Scoping Considerations
- 5. Project Schedule
- 6. Review/Comment Instructions
- 7. Questions & Comments



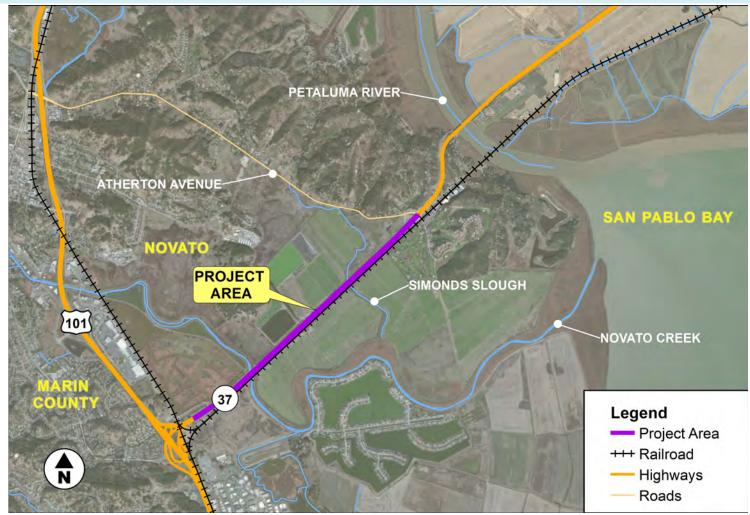


- 1. Caltrans received 26 comments during the November 2021 scoping public review period.
- 2. One of the key themes of the comments was to build a causeway instead of an embankment.
- 3. A separate Caltrans planning study, SR 37 Planning and Environmental Linkages Study (PEL Study), identified the existing SR 37 corridor for long term development and a causeway as a solution to address projected sea level rise.
- 4. Based on the comments received during the first scoping public review period and the SR 37 PEL Study, Caltrans has decided to revise the proposed project from an embankment to a causeway.



#### **Project Purpose and Need**





#### **PURPOSE**

The purpose of the proposed Project is to address recurring flooding issues that occur in low lying areas on SR 37 and accommodate projected 2130 sea level rise.

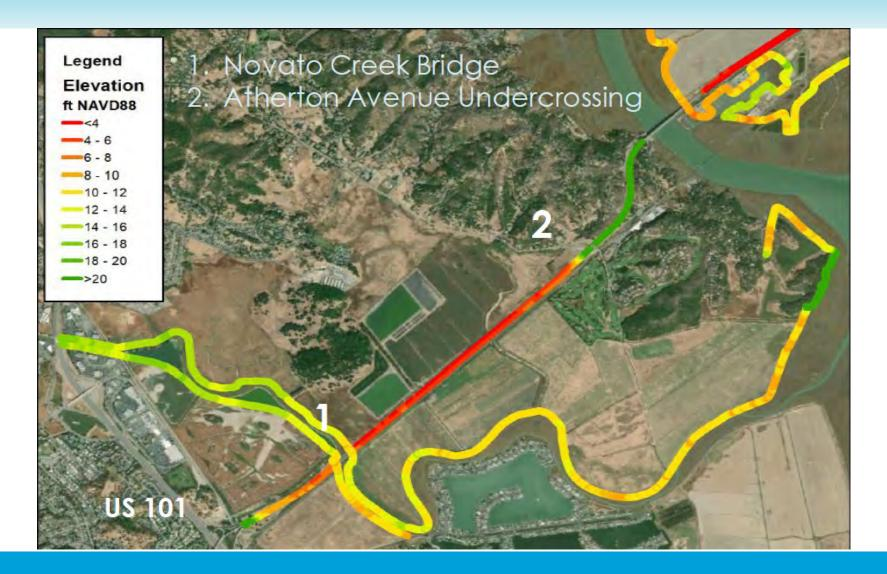
#### NEED

Highway flooding occurs during winter rain and high tide events, causing delays and closures. The roadway within the project limits is relatively low-lying, about 2 to 6 feet.



### **Existing Profile and Levees**







#### **Deficiencies: 2017 Flooding**







#### **Deficiencies: 2019 Flooding**











#### **Revisions to Proposed Project**



BEFORE November 2021

PROJECT LIMITS U.S. 101 in Marin County to SR 121 in Sonoma County

#### **PROPOSED PROJECT**

The proposed project would raise SR 37 on an embankment, replace Novato Creek Bridge, and modify Simonds Slough, Atherton Avenue Undercrossing, and Petaluma River Bridge. AFTER December 2022

PROJECT LIMITS U.S. 101 to Atherton Avenue Undercrossing, Marin County

#### PROPOSED PROJECT

The proposed project would raise SR 37 on a causeway and replace the Novato Creek Bridge.



#### **Alternatives**



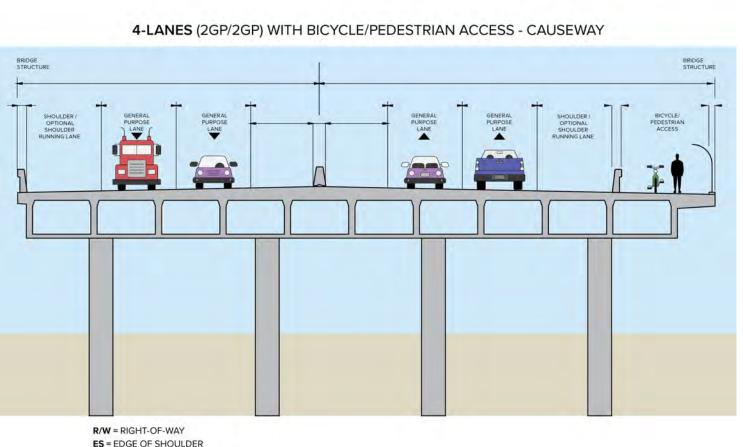
Two Alternatives would be analyzed in the environmental document.

- Build Alternative
- No-Build Alternative



#### **Build Alternative**





accommodate projected 2130 sea level rise and recurring flooding on SR 37 from U.S. Highway 101 to Atherton Avenue (PM 11.2-13.8) in Marin County.

This project proposes to

The Build Alternative would elevate 2.5 miles of roadway on a causeway consisting of four lanes, a median, a median barrier, inside shoulders and outside shoulders, a bike/pedestrian path with a 2-foot-wide outside barrier.

ETW = EDGE OF TRAVEL WAY



#### **Build Alternative: Phase 1**





- First fundable package.
- Phase 1: Replace Novato
  Creek Bridge with a
  causeway to projected year
  2130 SLR elevation.

Visual simulation above: Novato Creek Bridge



#### **Build Alternative – Phase 1**







#### **Build Alternative: Phase 2**





- **Phase 2:** Build the remaining portions of the causeway to accommodate the projected 2130 Sea Level Rise (SLR) elevation.
- Build the causeway east of the Novato Creek Bridge towards the Atherton Avenue undercrossing and west of the Novato Creek Bridge to the US 101 interchange.



#### **Build Alternative – Phase 2**







### **No-Build Alternative**

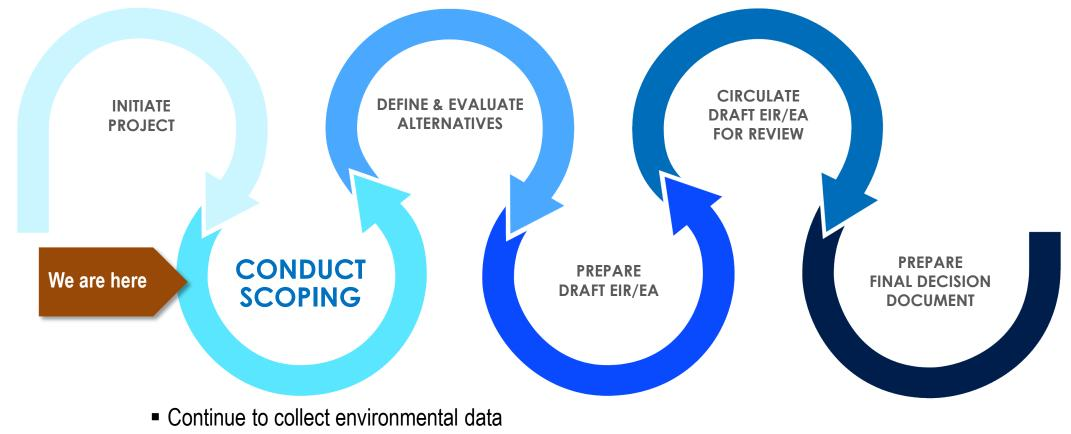


- No improvements to SR 37 would be made.
- This alternative would not address sea level rise and flooding.



#### **Environmental Process**





- Conduct outreach with public and agencies
- Identify issues and concerns
- Refine project purpose and need



### **Purpose of an Environmental Document**



- Assesses the potential environmental impacts of the proposed project on the physical, human, and natural environment.
- Discusses feasible alternatives that the project is considering.
- Identifies measures to avoid, reduce, and mitigate any potential impacts as a result of the project.



### **Level of Environmental Document**



- An Environmental Impact Report/Environmental Assessment (EIR/EA) is required for this project.
  - EIR California Environmental Quality Act (CEQA)
  - EA National Environmental Policy Act (NEPA)
- Caltrans is the lead agency under NEPA and CEQA and will prepare and approve the joint environmental document.



#### Human Environment









Existing and Future Land Use	Consistency with State, Regional and Local Plans and Programs	Parks and Recreational Facilities
Community Character and Cohesion	<b>Environmental Justice</b>	Utilities/Emergency Services
Traffic and Transportation/ Pedestrian and Bicycle Facilities	Visual/Aesthetics	<b>Cultural Resources</b> (Archaeology and Historic Structures)



#### **Physical Environment**





Hydrology and Floodplain	Water Quality and Stormwater Runoff	Geology/Soils/Seismic Topography
Hazardous Waste/ Materials	Air Quality	Noise



#### **Biological Environment**







#### **Project Schedule**



Draft Environmental Document	Spring 2023
Public Meeting	Summer 2023
Complete Environmental Phase	Fall 2023
Complete Design	Spring 2026*
Begin Construction	Summer 2027*

\* Target dates and pending funding availability.



#### Your thoughts are important to us



What other resources or issues should we study? What other solutions should we consider?

Comment period ends: <u>1/13/2023 @ 5pm</u> Please submit your comments using one of the two ways listed: Email: <u>SR37FloodProject@dot.ca.gov</u>

> Postal mail: Caltrans District 4 Cody Ericksen P.O. Box 23660, MS 8B Oakland, CA 94623







# Link to project website: http://www.sr37corridorprojects.com/



#### **Questions and Comments**



# **Thank You! Comments?** Suggestions? Questions?